

Welcome by Olivier Gupta

Deputy Head, Météo France



Météo-France, a weather and climate service

- Provide the State and other customers with meteorological forecasts which are constantly improving, for
 - people and goods' safety,
 - weather assistance to air traffic management,
 - assistance to decision-making
- Produce and make available the most reliable data and scientific analysis on climate evolutions and their consequences
- Contribute to define and implement the public policies in those two areas



Our ambition

- Be a weather and climate service which is
 - recognized for being at the top level in scientific, technical and operational issues,
 - recognized for its efficiency and effectiveness,
- and regarded internationally as a benchmark for good practices



Our values

- Commitment to duty
- Scientific and technical excellence
- Innovative spirit
- Rigour
- Openness

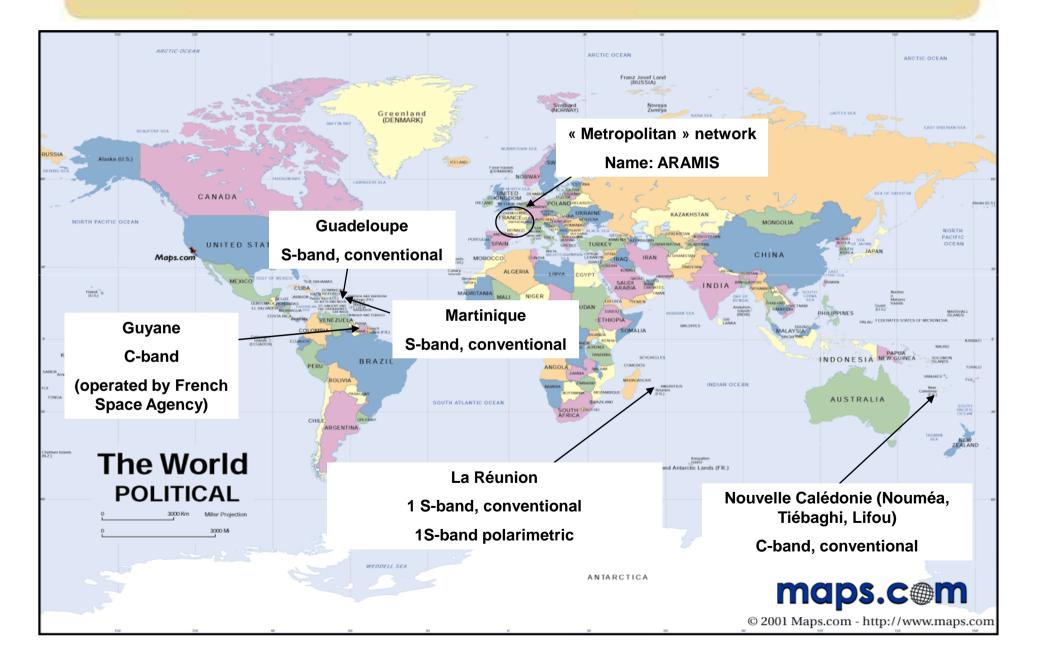




Météo France and weather radars

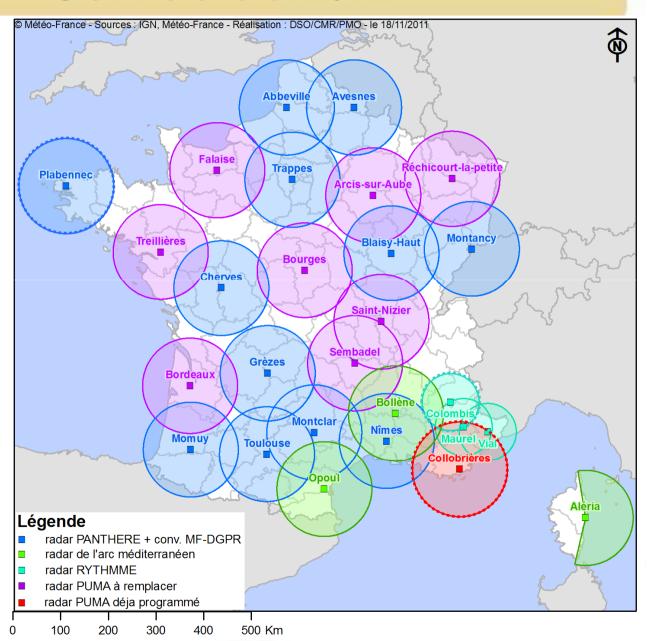


French weather radar waves in the world ...



ARAMIS at the end of 2012

- All Doppler
- 26 overall
- 6 S (2 DPOL)
- 2 X (2 DPOL)
- 18 C (11 DPOL)



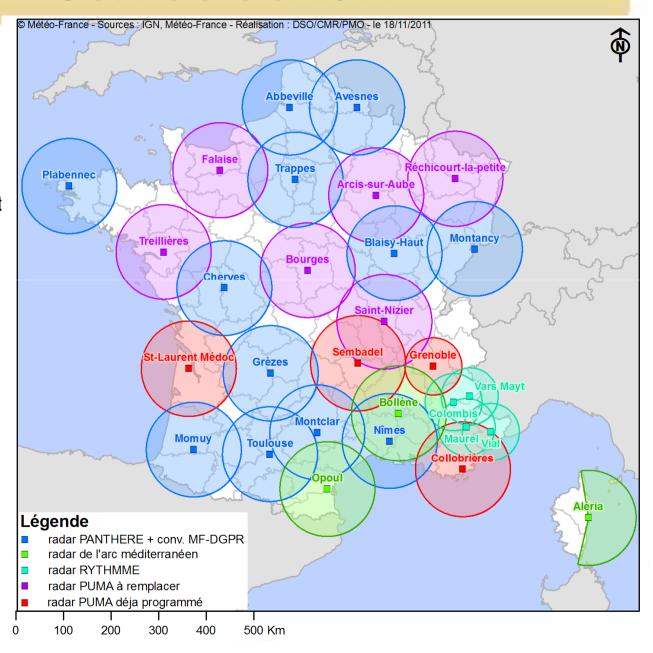
ARAMIS at the end of 2014

- All Doppler
- 30 overall
- 5 S (2 DPOL)
- 4 X (4 DPOL) hors Vial
- 19 C (13 DPOL)
- + 2 X-band Airport radars (at CDG & Nice) coupled with lidars

Changes / 2012:

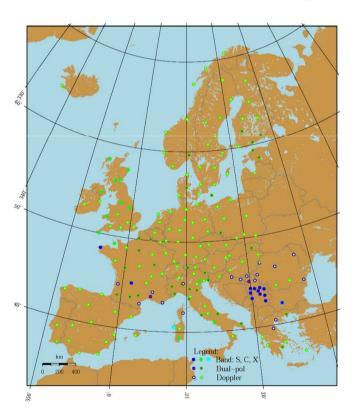
[New X-band: Vars Mayt][New X-band: Grenoble][Replacement of Bordeaux][Remplacement of Sembadel]

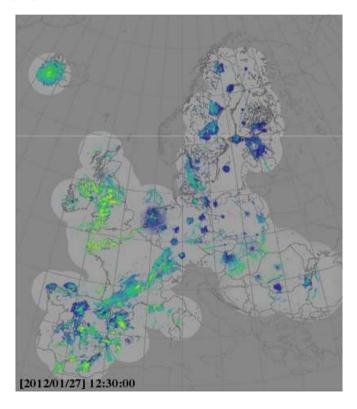
Target: network fully polarimetric by 2020



Weather radars in Europe

Odyssey – The first European radar data center, developed by Météo France & the UK Met Office in the frame of EUMETNET/OPERA









Applications of weather radar data in France

- Surveillance / Nowcasting
- Hydrology Strong Partnership with DGPR
- Numerical Weather Prediction (Data Assimilation)
- Aviation Meteorology (Airport / TMA / En-Route)
- Climate Studies Reanalysis
- Research Case studies Climatological studies





Some questions / issues from an operator point of view

- How to protect in the long run the meteorological radar network observing capabilities against wind farms, RLAN, ... ?
- How mature / affordable is the phased-array technology?
- Radars & Rain Gauges: how to combine them optimally? Do we still need gauges in the context of polarimetric radars?
- Radar frequency: how to choose optimally the wavelength of a new radar? What is the minimum guaranteed range of X-band radars?
- What are the main obstacles to automated quantitative use of weather radars ? How to overcome them ?







